# THE CITY OF VANCOUVER MAN STREET PROMISE Supporting Businesses Throughout Reconstruction

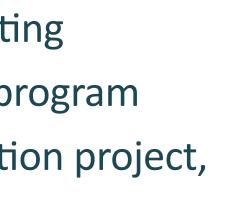


## **PRESENTATION OVERVIEW**

**1.** Discuss best-practices and lessons learned for implementing a community-led design process and a business retention program focused on mitigating the impacts of a large-scale construction project, particularly with underserved community members and business owners

**2.** Evaluate construction sequencing approaches and develop enforceable construction documents that balance construction progress and impacts

**3.** Review Main Street's history, historic elements that are important to the community, and informing design decisions for new amenities that create a modern, inviting Main Street while honoring history



## MEET YOUR SPEAKERS









### **CHRIS HARDER**

Deputy Director of Economic Prosperity and Housing Department





### RYAN LOPOSSA, PE

Streets & Transportation Manager



### WILL GRIMM, AIA

Urban Design Lead/Principal

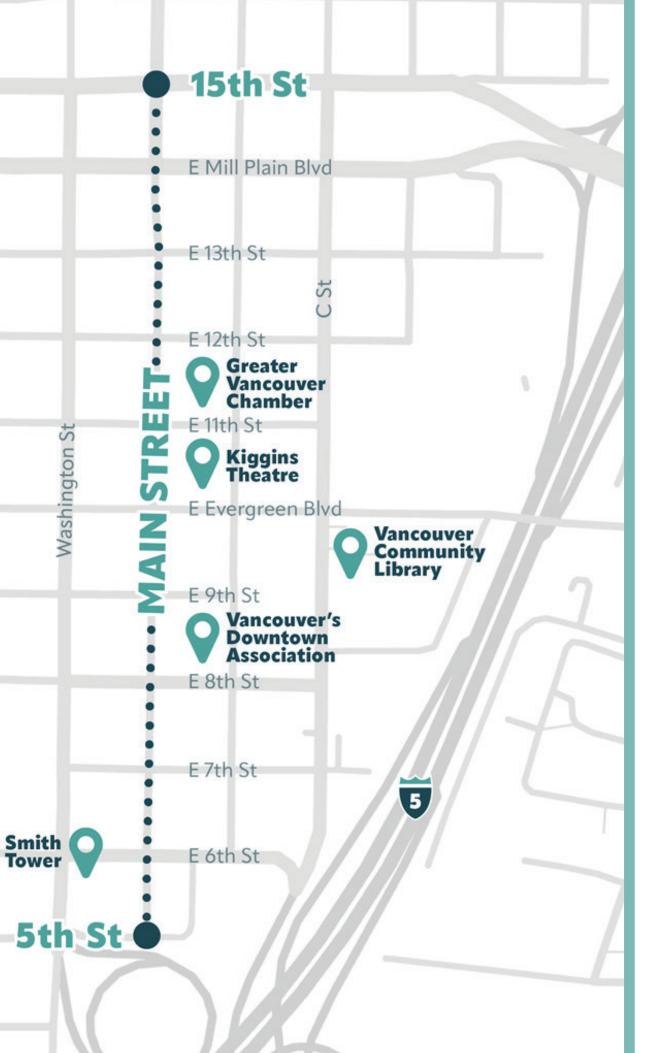




## Project **OVERVIEW**

- » Overview
- » History
- » Goals
- » Public Outreach

### » Design Elements



## **OVERVIEW**

### The case for Main Street:

The roadway, sidewalks, and adjacent outdoor  $\gg$ spaces on Main Street will be reconfigured to improve safety, foster a sense of community, and support economic prosperity.

### Funding:

- American Rescue Plan Act (ARPA) **>>**
- **City Transportation Fund >>**
- Multi-Family Tax Exemption Public Benefit **>>**
- **Utility Fund >>**
- **City of Vancouver General Fund >>**






## **PROJECT HISTORY**

MAIN STREET - VANCOUVER, WASH.

### Photos from the 1920's and 1940's





## **PROJECT HISTORY**

### PHOTOS COURTESY OF THE CLARK COUNTY HISTORICAL MUSEUM



Honor and celebrate the history of downtown Vancouver

**Guiding Principles** 



Build upon existing, and establish new, partnerships with local businesses and the community



Create a stronger sense of community identity and a welcoming place for Vancouver residents and visitors



Create an environment for renewed businesses and property owners' investment



**Connect Main Street, Esther Short** Neighborhood, the Waterfront and Fort Vancouver National Historic Site



Create an attractive, coordinated and quality downtown environment that can be a model for future improvements

& Vehicles

» Accessible to All

» Support Main Street Businesses

## **PROJECT GOALS & GUIDING PRINCIPLES**

### » Increase Safety for People

### » Connected Infrastructure





**On-Street Parallel Parking** 

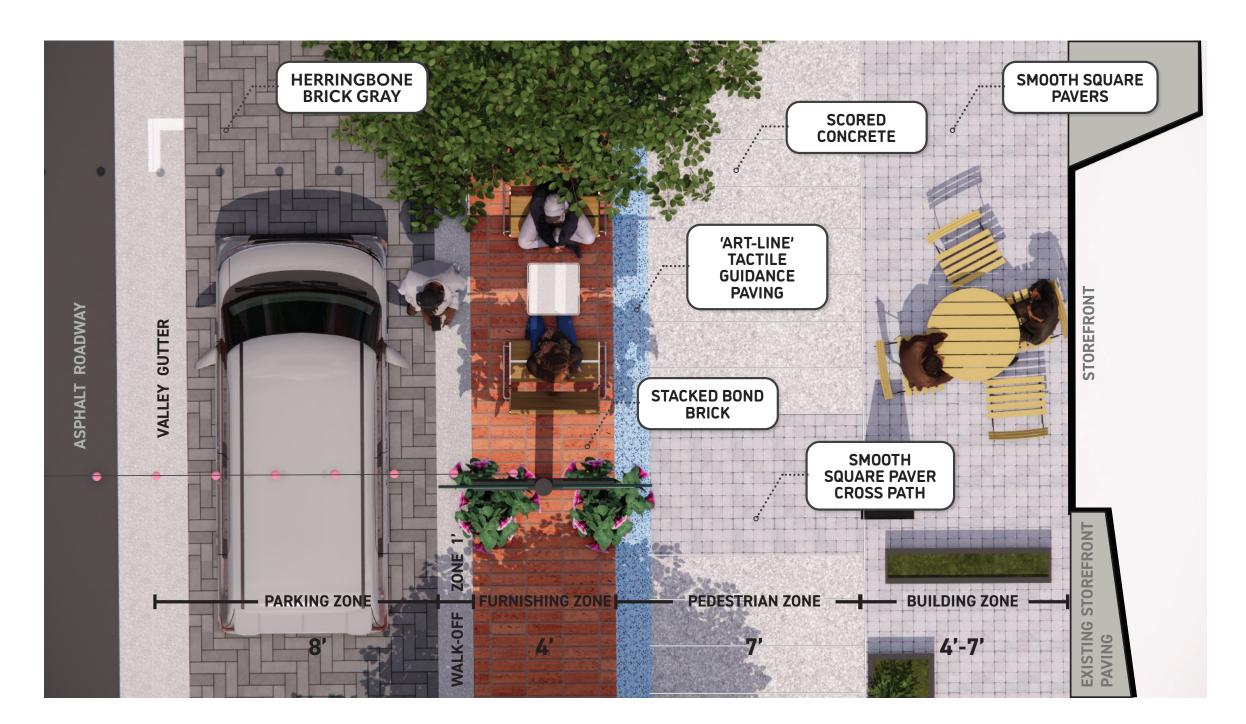
**Curbless Condition** 

**Tactile Guidance** 

**ACCESSIBLE:** An accessible destination to meet, gather, shop, & dine.

### Wider Sidewalks

## **DESIGN ELEMENTS & IMPROVEMENTS Main Street Paving Materials**



**ACCESSIBLE:** An accessible destination to meet, gather, shop, & dine.





# **CONNECTED:** A connected Main Street with links to downtown destinations.

### **Key Routes**

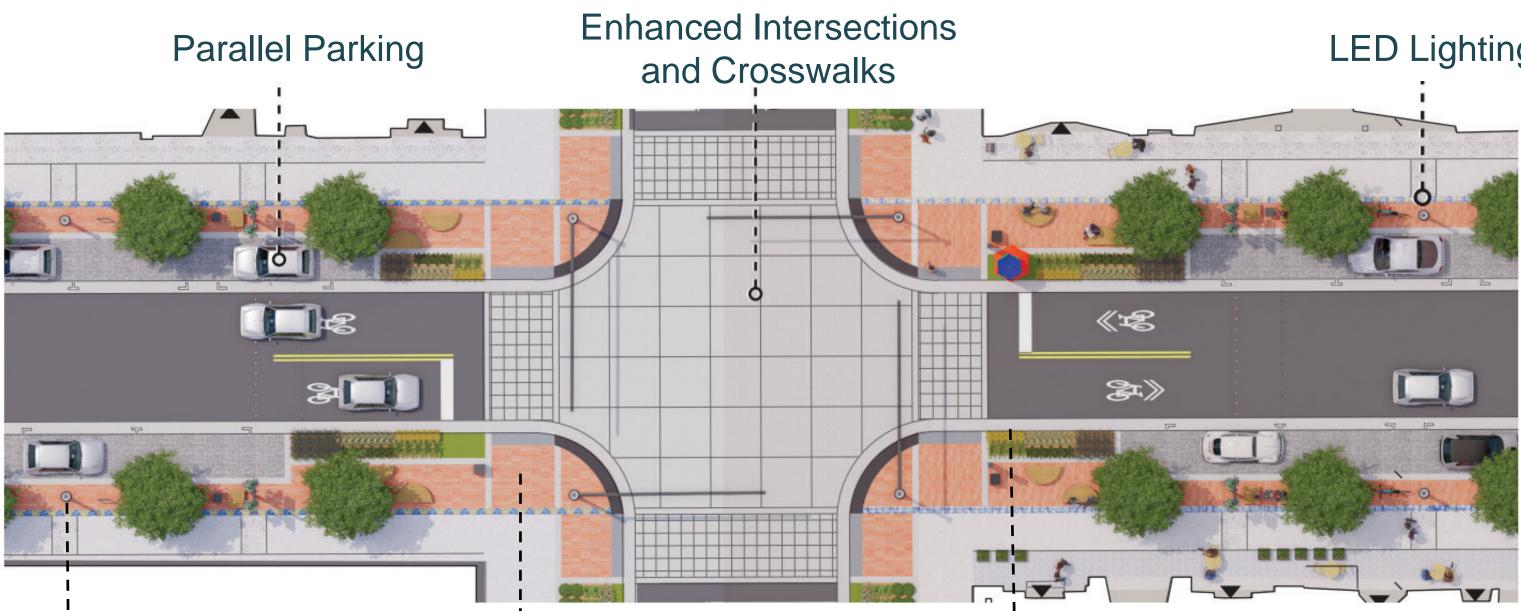


### **Downtown Loop**



Gateways





Pedestrian Scale Lighting **Extended Sidewalks** 

**Curbless Condition** 

**SAFE:** A safe environment for walking, biking, rolling, & driving.



### LED Lighting




**SAFE:** A safe environment for walking, biking, rolling, & driving.



# BEFORE CONSTRUCTION





### MAIN STREET PROMISE Safe. Accessible. Connected.

### **Open for Business**

The City of Vancouver and VDA are committed to supporting Main Street businesses throughout the project, including:

- Providing economic assistance programs Special marketing during construction
- Enhanced communication Promoting Main Street on social media

- Business advocacy
- One-on-one site visits Informational Coffee Corner events
- Block Captains program

Learn more and get invo ainStreetPro

MacKey & Soo

VDa 📰 🏧

## **BUSINESS RETENTION** PLAN

- » Mapping

### » Communication Plan

### » Business Assistance Plan

### » National Main Street Center's "All Member **Community Discussion**"





Scan to visit the Main Street Promise website!

## **COMMUNITY-WIDE OUTREACH**

- Interpretation
- » Door to Door

### » Open House Event Series

# » Material Translation &

### » Digital Amplification





Scan to visit the Project Advisory Group's web page!

## **PROJECT ADVISORY** GROUP

» Member Makeup

### » Participation & Feedback

15

### **ENGAGEMENT WITH PUBLIC BOARDS & COMMISSIONS**

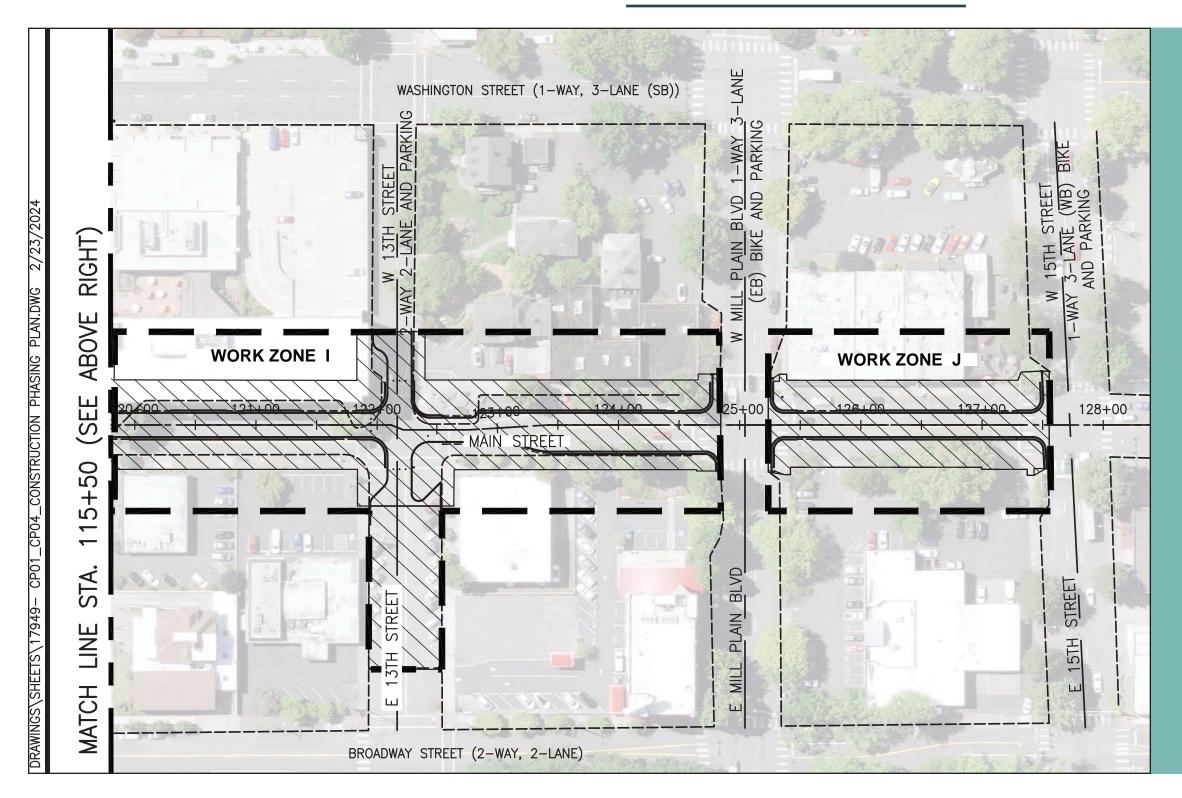
- Vancouver Accessibility Task Force **>>**
- Downtown Stakeholders forum  $\gg$
- Culture, Arts, & Heritage Commission **>>**
- Transportation & Mobility Commission **>>**
- **Historic Preservation Commission**  $\gg$
- **Urban Forestry Commission >>**
- Parking Advisory Committee **>>**
- Vancouver's Downtown Association **>>**
- Vancouver's Downtown Association Design **>>** Committee

- Vancouver's Downtown Association Design **>>** Committee
- **Uptown Village Association >>**
- Arnada Neighborhood **>>**
- **Esther Short Neighborhood** >>
- Vancouver Farmer's Market Board >>
- Visit Vancouver Board **>>**
- Columbia River Economic Development Council **>>**
- WA State School for the Blind >>
- WA School for the Deaf **>>**

"When we asked our community about our approach for Main Street's update, we heard that we should think big, focus on the pedestrian experience, and make the corridor safer, more accessible, and better connected for all users. Over the past year we received feedback from more than 20 City and community boards and commissions meetings, five project advisory group meetings, three open house events, two public surveys, plus, numerous online and in-person interactions with property owners, businesses, and community members. Today we have a design that will meet and surely exceed those expectations."

> ~Anne McEnerny-Ogle Mayor - City of Vancouver

## **CONSTRUCTION MANAGEMENT/ BUSINESS IMPACT OUTREACH**






» Surveys

### » Local **Contractors**

» Construction **Documents** Integration

# DURING CONSTRUCTION





### Improvements are coming to **Main Street in Downtown** Vancouver.

## **BUSINESS RETENTION STRATEGY IMPLEMENTATION**

- **Block Captains >>**
- **Coffee Corners >>**
- **Grant Programs >>**
- Social Media Campaigns **>>**
- **Community Engagement Activities >>**




## CONSTRUCTION MANAGEMENT/ MITIGATING IMPACTS

- » Wayfinding
- » Business Open Signs
- » Parking Management
- » Monitoring Contractor Compliance
- » During Construction Survey

### **HISTORICAL & CULTURAL MONITORING CONSIDERATIONS**

- » Cultural & Historical Assets
- Integrating Into the Design  $\gg$
- Historic Observations During Construction **>>**
- » Performance Specifications for Contractor to Mitigate Impacts



# AFTER CONSTRUCTION







## AFTER CONSTRUCTION PROCESS & EVENTS

- » Business Owner Feedback
- » Community Concerns
- » Events/Festivals
- » Business Retention DataCollection



# WHAT'S NEXT » Downtown Redevelopment study

- » Waterfront Gateway
  - Redevelopment
- » Downtown Parking & Active
  - **Mobility Plan**


### » Interstate Bridge Replacement (IBR)

### **SUCCESS AND LESSONS LEARNED**



### SUCCESS AND LESSONS LEARNED

(~









## **THANK YOU!**



### JASON IRVING, PE

Senior Project Manager / Principal **260.334.5118** ⊠ jirving@mackaysposito.com







### **CHRIS HARDER**

Deputy Director of Economic Prosperity and Housing Department ☞ 360.356.0250 Chris.Harder@cityofvancouver.us





Scan to visit the Main Street Promise website!





### RYAN LOPOSSA, PE

Streets & Transportation Manager **360.487.7706** ⊠ ryan.lopossa@cityofvancouver.us



### WILL GRIMM, AIA

Urban Design Lead/Principal **802.595.9448** ⊠ will@firstfortyfeet.com

